
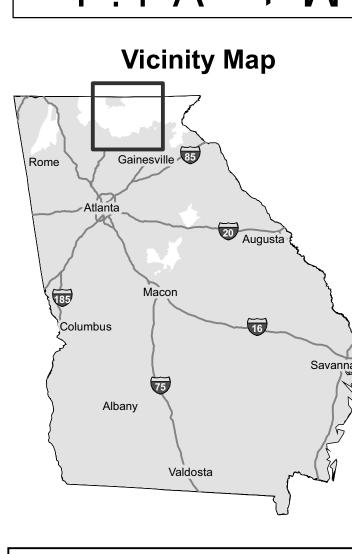
United States Department of Agriculture

America's Great Outdoors



Blue Ridge District **National Forests** Chattahoochee-Oconee Use Map Motor Vehicle



Information Sources Chattahoochee-Oconee National Forests 1755 Cleveland Highway

Gainesville, GA 30501 770-297-3000 Blue Ridge District

1881 Hwy. 515 Blairsville, GA 30514 706-745-6928

Chattooga River District Clayton Office Clarkesville Office 809 Highway 441 South 200 Highway 197 North, Clayton, GA 30525 Clarkesville, GA 30523 706-782-3320 706-754-6221


Conasauga District 3941 Highway 76 Chatsworth, GA 30705 706-695-6736

Oconee District 1199 Madison Road Eatonton, GA 31024 706-485-7110/1776

In Case of Emergency, Contact: Rabun Co. Sheriff's Department 706-782-3612 Stephens Co Sheriff's Department 706-886-2525 Habersham Co. Sheriff's Department 706-754-6666 White Co. Sheriff's Department 706-865-5177 Banks Co. Sheriff's Department 706-677-2248

Towns Co. Sheriff's Department 706-896-4444 Lumpkin Co. Sheriff's Department 706-864-0414 Union Co. Sheriff's Department





Travel & recreate with minimum impact. Respect the environment and the rights of others. Educate yourself plan and prepare before you go. Allow for future use of the outdoors, by leaving it better than you found it. Discover the rewards of responsible recreation. For more information on Tread Lightly!, go to www.treadlightly.org or call 1-800-966-9900.

The U.S. Department of Agriculture (USDA) prohibits discrimination in all its programs and activities on the basis of race, color, national origin, age, disability, and where applicable, sex, marital status, familial status, parental status, religion, sexual orientation, genetic information, political beliefs, reprisal, or because all or part o an individual's income is derived from any public assistance program. (Not all prohibited bases apply to all programs.) Persons with disabilities who require alternative means for communication of program information (Braille, large print, audiotape, etc.) should contact USDA's TARGET Center at (202) 720-2600 (voice and TDD). To file a compliant of discrimination, write to USDA, Director, Office of Civil Rights, 1400 Independence Avenue, S.W., Washington, D.C. 20250-9410, or call (800) 795-3272 (voice) or (202) 720-6382 (TDD). USDA is an equal opportunity provider and

PURPOSE AND CONTENTS OF THIS MAP

This map dated 10/1/2007 shows the National Forest System roads, National Forest System trails, and the areas on National Forest System lands in the Chattahoochee-Oconee National Forests that are designated for motor vehicle use pursuant to 36 CFR 212.51. The map also contains a list of those designated roads, trails, and areas that enumerates the types of vehicles that are allowed on each route and in each area and any seasonal restrictions that apply on those routes and in those areas.

Designation of a road, trail, or area for motor vehicle use by a particular class of vehicle under 36 CFR 212.51 should not be interpreted as encouraging or inviting use, or to imply that the road, trail or area is passable, actively maintained, or safe for travel. Motor vehicle designations include parking along designated routes and at facilities associated with designated routes when it is safe to do so and when not causing damage to National Forest System resources. Seasonal weather conditions and natural events may render designated routes and trails impassable for extended periods. Designated areas may contain dangerous or impassable terrain. Many designated roads and trails may be passable only by high-clearance vehicles or four-wheel drive vehicles. Maintenance of

designated roads and trails will depend on available resources, and many may receive little maintenance. This motor vehicle use map identifies those roads, trails, and areas designated for the motor vehicle use under 36 CFR 212.51 for the purpose of enforcing the prohibition at 36 CFR 261.13. This is a limited purpose. The other public roads are shown for information and navigation purposes only and are not subject to

designation under the Forest Service travel management These designations apply only to National Forest System roads, National Forest System trails, and areas on National Forest System lands.

OPERATOR RESPONSIBILITIES

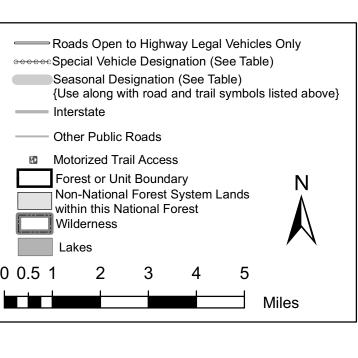
Operating a motor vehicle on National Forest System roads, National Forest System trails, and in areas on National Forest System lands carries a greater responsibility than operating that vehicle in a city or other developed setting. Not only must the motor vehicle operators know and follow all applicable traffic laws, but they need to show concern for the environment as well as other forest users. The misuse of motor vehicles can lead to the temporary or permanent closure of any designated road, trail, or area. Operators of motor vehicles are subject to State traffic law, including State requirements for licensing, registration, and operation of the vehicle in

Motor vehicle use, especially off-highway vehicle use, involves inherent risks that may cause property damage, serious injury, and possibly death to participants. Riders should drive cautiously and anticipate rough surfaces and features, such as snow, mud, vegetation, and water crossings common to remote driving conditions. Participants voluntarily assume full responsibility for these damages, risks, and dangers. Motor vehicle operators should take care at all times to protect themselves and those under their responsibility.

Much of the Chattahoochee-Oconee National Forests are remote, and medical assistance may not be readily available. Cellular telephones do not work in many areas of the Chattahoochee-Oconee National Forests. Operators should take adequate food, water, first aid supplies, and other equipment appropriate for the conditions and expected weather. ALWAYS REMEMBER TO RESPECT PRIVATE LAND!

PROTECT YOUR PRIVILEGE. STAY ON DESIGNATED ROADS, TRAILS AND IN DESIGNATED AREAS. You should read and understand this map in its entirety. If you have questions, please contact the Chattahoochee-Oconee National Forests for clarification.

Road, trail, and area users must comply with this map, as well as all Federal, State, and local laws and regulations. Compliance with these rules is the responsibility of the user.



EXPLANATION OF LEGEND ITEMS

Roads Open to Highway Legal Vehicles Only: These roads are open only to motor vehicles licensed under

State law for general operation on all public roads within the

Special Vehicle Designation:

This symbol indicates that the road or trail is open to classes of vehicles other than those listed above. Refer to the Seasonal and Special Designation Table for further instructions.

Seasonal Designation:

This symbol, used in conjunction with one of the other road or trail symbols, indicates that the road or trail is open only during certain portions of the year. Refer to the Seasonal and Special Designation Table for further instructions. Motorized Trail Access:

This symbol indicates a trail head for access to a motorized route. Not all motorized routes have trail heads and those that do may range from primitive to developed.

PROHIBITIONS

It Is prohibited to posses or operate a motor vehicle on National Forest System lands on the Chattahoochee-Oconee National Forests other than in accordance with these designations (CFR 261.13)

Violations of 36 CFR 261.13 are subject to a fine of up to \$5,000 or imprisonment for up to 6 months or both (U.S.C. 3571(e)). This prohibition applies regardless of the presence or absence of signs. This map does not display non motorized uses, oversnow uses, or other facilities and attractions on the Chattahoochee-Oconee National Forests. Obtain a forest Designated roads, trails and areas may also be subject to temporary, emergency closures, and visitors must comply with signs notifying them of such restrictions. A national forest may issue an order to close a road, trail or area on a temporary basis to protect the life, health, or safety of forest visitors or the natural or cultural resources in these areas. Such a temporary and/or emergency closures are consistent with the Travel Management Rule (36 CFR 212.52(b); 36 CFR 261 subpart B).

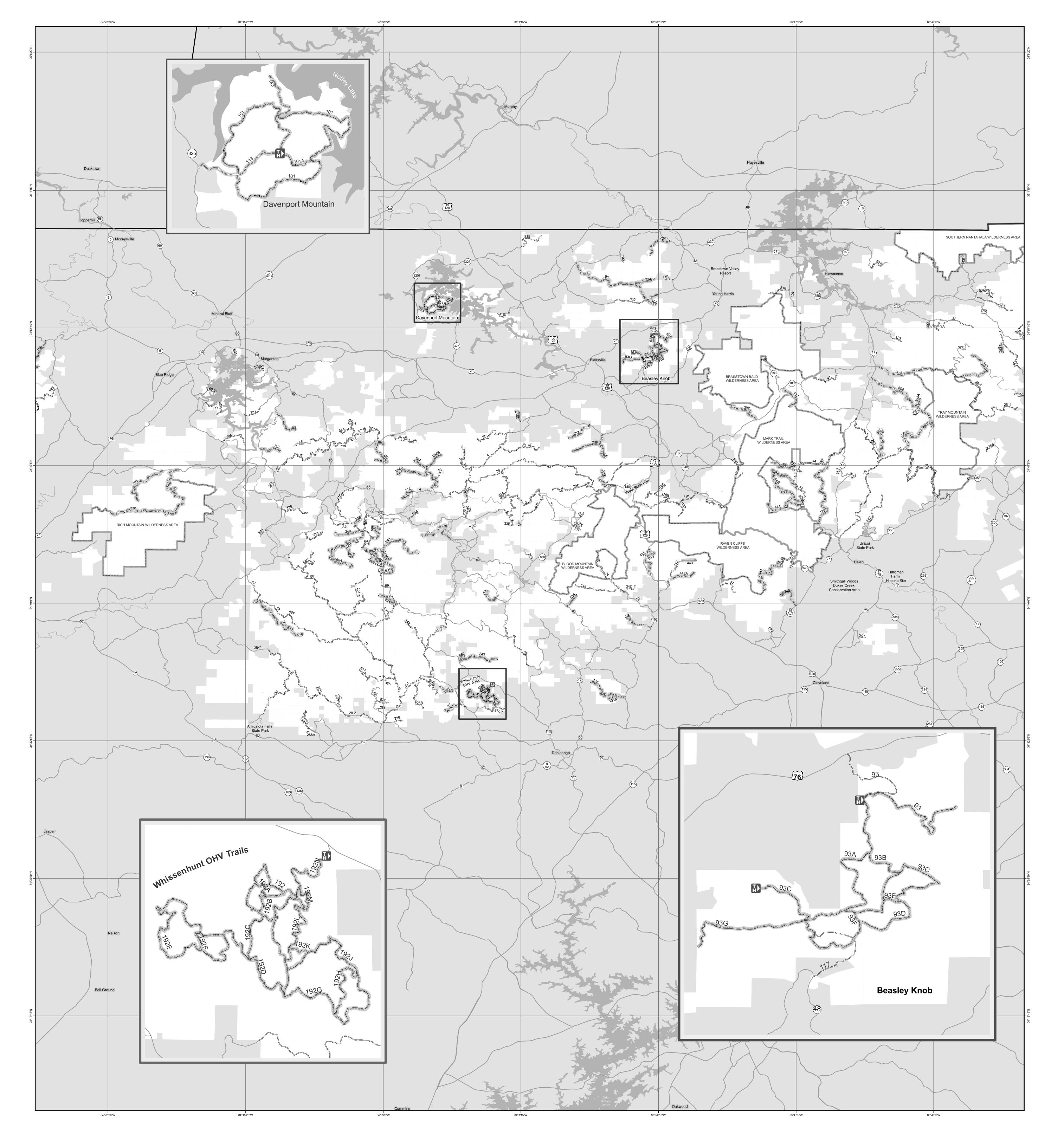
The designation "road or trail open to all motor vehicles"

does not supercede vehicle size or weight limits imposed

through State traffic law.

Seasonal and Special Vehicle Designations

	Seasonai	anu 3	peciai	ven	icie Desi	gnatioi	15
Route Number	Legend	Special Vehicle Designation	Dates Allowed	Route Number	Legend	Special Vehicle Designation	Dates Allowe
248	Roads open to highway legal vehicles only, with Seasonal Designation	Seasonal Designation	03/ 15- 12/ 15	268A	Roads open to highway legal vehicles only, with Seasonal Designation	Seasonal Designation	09/ 01- 12/ 31
766A	Roads open to highway legal vehicles only, with Seasonal	Seasonal Designation	03/ 15- 12/ 15	236B	Roads open to highway legal vehicles only, with Seasonal Designation	Seasonal Designation	03/ 15- 11/ 15
797	Designation Roads open to highway legal vehicles only, with Seasonal	Seasonal Designation	03/ 15- 12/ 15	135A	Roads open to highway legal vehicles only, with Seasonal	Seasonal Designation	09/ 01- 12/ 31
37B	Designation Roads open to highway legal vehicles only, with Seasonal	Seasonal Designation	04/ 15- 11/ 15	143	Roads open to highway legal vehicles only, with Seasonal	Seasonal Designation	03/ 01- 12/ 15
654	Designation Roads open to highway legal vehicles only, with Seasonal	Seasonal Designation	04/ 15- 11/ 15	886	Roads open to highway legal vehicles only, with Seasonal	Seasonal Designation	03/ 15- 12/ 15
647	Designation Roads open to highway legal vehicles only, with Seasonal	Seasonal Designation	04/ 15- 12/ 15	766	Designation Roads open to highway legal vehicles only, with Seasonal	Seasonal Designation	03/ 15- 12/ 15
298	Designation Roads open to highway legal vehicles only, with Seasonal	Seasonal Designation	03/ 15- 12/ 15	69A	Roads open to highway legal vehicles only, with Seasonal	Seasonal Designation	03/ 15- 12/ 15
264	Designation Roads open to highway legal vehicles only, with Seasonal	Seasonal Designation	03/ 15- 12/ 15	698	Designation Roads open to highway legal vehicles only, with Seasonal	Seasonal Designation	03/ 15- 12/ 15
100	Designation Roads open to highway legal vehicles only, with Seasonal	Seasonal Designation	03/ 15- 12/ 15	656	Designation Roads open to highway legal vehicles only, with Seasonal	Seasonal Designation	03/ 15- 12/ 15
774	Designation Roads open to highway legal vehicles only, with Seasonal	Seasonal Designation	03/ 15- 12/ 15	44D	Roads open to highway legal vehicles only, with Seasonal	Seasonal Designation	04/ 15- 12/ 01
308	Designation Roads open to highway legal vehicles only, with Seasonal	Seasonal Designation	03/ 15- 12/ 15	44C	Designation Roads open to highway legal vehicles only, with Seasonal	Seasonal Designation	10/31-11/3/07 11/21-11/24/0
69C	Designation Roads open to highway legal vehicles only, with Seasonal	Seasonal Designation	03/ 15- 12/ 15	443A	Roads open to highway legal vehicles only, with Seasonal	Seasonal Designation	12/5-12/8/07 11/7-11/10/07 12/5-12/8/07
44B	Designation Roads open to highway legal vehicles only, with Seasonal	Seasonal Designation	10/31-11/3/07 11/21-11/24/07	334	Designation Roads open to highway legal vehicles only, with Seasonal	Seasonal Designation	12/27-12/29/0 03/ 01- 12/ 31
97	Designation Roads open to highway legal vehicles only, with Seasonal	Seasonal Designation	12/5-12/8/07 03/ 15- 12/ 15	291	Designation Roads open to highway legal vehicles only, with Seasonal	Seasonal Designation	03/ 15- 12/ 15
274	Designation Roads open to highway legal vehicles only, with Seasonal	Seasonal Designation	03/ 15- 12/ 15	287	Designation Roads open to highway legal vehicles only, with Seasonal	Seasonal Designation	03/ 15- 12/ 15
395	Designation Roads open to highway legal vehicles only, with Seasonal	Seasonal Designation	03/ 15- 12/ 15	295	Designation Roads open to highway legal vehicles only, with Seasonal	Seasonal Designation	10/19-10-21/0 11/22-11/25/0
97	Designation Roads open to highway legal vehicles only, with Seasonal	Seasonal Designation	03/ 15- 12/ 15	249A	Designation Roads open to highway legal vehicles only, with Seasonal	Seasonal Designation	03/ 15- 12/ 15
119	Designation Roads open to highway legal vehicles only, with Seasonal	Seasonal Designation	03/ 15- 12/ 15	244	Designation Roads open to highway legal vehicles only, with Seasonal	Seasonal Designation	01/ 01- 12/ 13
292	Designation Roads open to highway legal vehicles only, with Seasonal	Seasonal Designation	03/ 15- 12/ 31	165	Designation Roads open to highway legal vehicles only, with Seasonal	Seasonal Designation	11/28-12/2/07 12/12-12/16/0
135	Designation Roads open to highway legal vehicles only, with Seasonal	Seasonal Designation	09/ 01- 12/ 31	95	Designation Roads open to highway legal vehicles only, with Seasonal	Seasonal Designation	03/ 15- 12/ 15
724	Designation Roads open to highway legal vehicles only, with Seasonal	Seasonal Designation	03/ 01- 12/ 31	639	Designation Roads open to highway legal vehicles only, with Seasonal	Seasonal Designation	11/7-11/10/07 12/5-12/8/07
82	Designation Roads open to highway legal vehicles only, with Seasonal	Seasonal Designation	03/ 15- 12/ 15	616	Designation Roads open to highway legal vehicles only, with Seasonal	Seasonal Designation	12/27-12/29/0 04/ 15- 10/ 30
264A	Designation Roads open to highway legal	Seasonal Designation	+-+	264B	Designation Roads open to highway legal vehicles only, with Seasonal	Seasonal Designation	03/ 15- 12/ 15
698A	vehicles only, with Seasonal Designation Roads open to highway legal	Seasonal Designation	03/ 15- 12/ 15	240	Designation Roads open to highway legal vehicles only, with Seasonal	Seasonal Designation	10/31-11/3/07 11/21-11/24/0
329	vehicles only, with Seasonal Designation Roads open to highway legal	Seasonal Designation	03/ 01- 12/ 31	164C	Designation Roads open to highway legal	Seasonal Designation	12/5-12/8/07 11/28-12/2/07
443	vehicles only, with Seasonal Designation Roads open to highway legal	Seasonal Designation	03/ 15- 12/ 15	44A	vehicles only, with Seasonal Designation Roads open to highway legal	Seasonal Designation	12/12-12/16/0 04/ 15- 12/ 01
319	vehicles only, with Seasonal Designation Roads open to highway legal	Seasonal Designation	12/5-12/8/07 12/27-12/29/07	249	vehicles only, with Seasonal Designation Roads open to highway legal	Seasonal Designation	03/ 15- 12/ 15
268	vehicles only, with Seasonal Designation Roads open to highway legal	Seasonal Designation	09/ 01- 12/ 31	243	vehicles only, with Seasonal Designation Roads open to highway legal	Seasonal Designation	03/ 15- 12/ 31
26-2	vehicles only, with Seasonal Designation Roads open to highway legal	Seasonal Designation	09/ 01- 12/ 31	796	vehicles only, with Seasonal Designation Roads open to highway legal	Seasonal Designation	03/ 15- 12/ 15
236A	vehicles only, with Seasonal Designation Roads open to highway legal	Seasonal Designation	03/ 15- 12/ 31	69B	vehicles only, with Seasonal Designation Roads open to highway legal	Seasonal Designation	03/ 15- 12/ 15
839	vehicles only, with Seasonal Designation Roads open to highway legal	Seasonal Designation	03/ 15- 11/ 15	617	vehicles only, with Seasonal Designation Roads open to highway legal	Seasonal Designation	04/ 15- 10/ 30
665	vehicles only, with Seasonal Designation Roads open to highway legal	Seasonal Designation	11/14-11/18/07 12/5-12/9/07	137	vehicles only, with Seasonal Designation Roads open to highway legal	Seasonal Designation	03/ 15- 12/ 15
	vehicles only, with Seasonal Designation	Seasonal Designation	03/ 15- 12/ 15	101	vehicles only, with Seasonal Designation Special Vehicle Designation	Vehicles less than 50",	03/15-12/31
178 37Δ	Roads open to highway legal vehicles only, with Seasonal Designation	Seasonal Designation Seasonal Designation	10/31-11/3/07 11/21-11/24/07 12/5-12/8/07	and 101A 93	Special Vehicle Designation	but no tracked vehicles Seasonal Designation Vehicles less than 50",	03/15-12/31
37A	Roads open to highway legal vehicles only, with Seasonal Designation	, and the second	04/ 15- 11/ 15	including 93A-93G 192	Special Vehicle Designation	but no tracked vehicles Seasonal Designation Vehicles less than 50",	03/15-12/31
338	Roads open to highway legal vehicles only, with Seasonal Designation	Seasonal Designation	10/19-10-21/07 11/22-11/25/07	including 192A-192M	,	but no tracked vehicles Seasonal Designation	



North American Datum of 1983 (NAD 83) Universal Transverse Mercator, zone xx